Downtown West Mixed-Use Plan (Google Project)

Community Meeting

October 19, 2020



Planning, Building and Code Enforcement

Interpretation

La interpretación en simultáneo para esta reunión se dará en los siguientes idiomas:

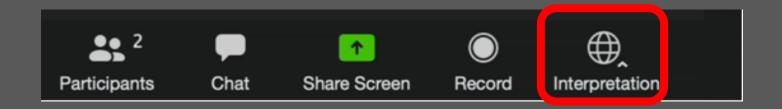
Español (Francisco) – bajo la opción Español

Por favor haz clic en el icono INTERPRETATION en tu barra de herramientas para acceder al idioma deseado

Phiên dịch đồng thời cho cuộc họp này sẽ được cung cấp bằng các ngôn ngữ sau:

Tiếng Việt (Loan) - theo tùy chọn Tiếng Việt

Vui lòng nhấp vào biểu tượng INTERPRETATION trên thanh công cụ của bạn để truy cập ngôn ngữ mong muốn





Agenda

- Staff and Applicant Presentation (6:30 to 7:10)
 - Staff overview of the project
 - Applicant presentation
 - Additional information available at <u>www.sanjoseca.gov/googleproject</u> and video presentations at <u>www.diridonsj.org/fall2020-google</u>
- Breakout Group Discussions (7:15 to 8:30)
 - Community members will be put into a breakout room with a facilitator, note taker, City staff, and applicant representative(s), where they can ask questions and provide comments on the updated submittal
- Meeting Adjournment (8:30)



Live Poll

- Meetings attended
- Demographic




Project Overview


Uses	Maximum Development
Residential	Up to 5,900 units
Office	Up to 7,300,000 gross square feet
Active Uses	Up to 500,000 gross square feet
Hotel	Up to 300 rooms
Limited-Term Corporate Accommodations	Up to 800 rooms
Event Center(s)	Up to 100,000 gross square feet
Central Utilities Plant(s)	Up to 130,000 gross square feet
Logistics/Warehouse	Up to 100,000 gross square feet

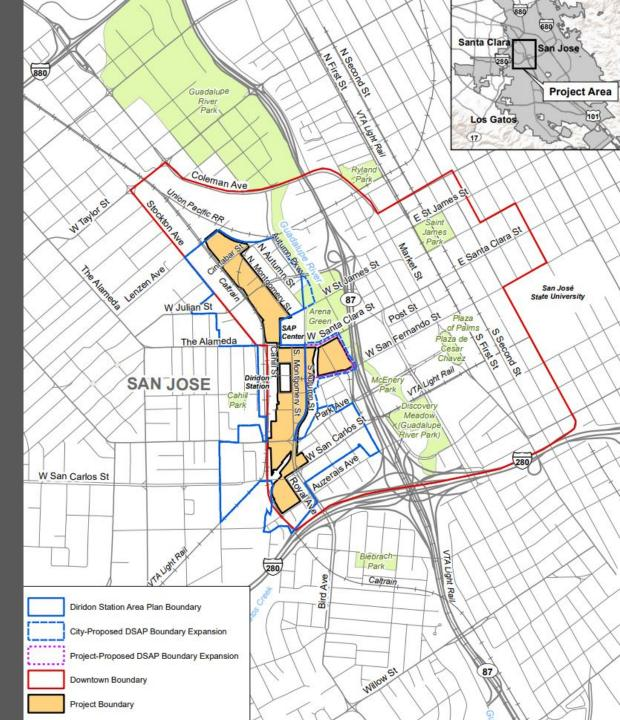
- Plans for transportation, open space, and infrastructure (including District Utilities)
- Design Standards and Guidelines as part of the Planned Development zoning and permit
- Applications for regulatory changes to enable the project (including land use designation changes to allow housing)



Planning Context

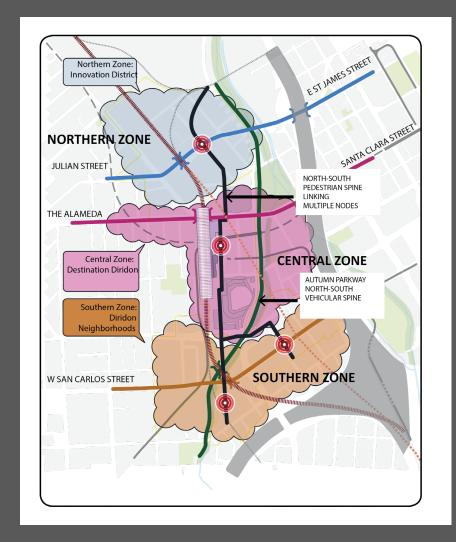


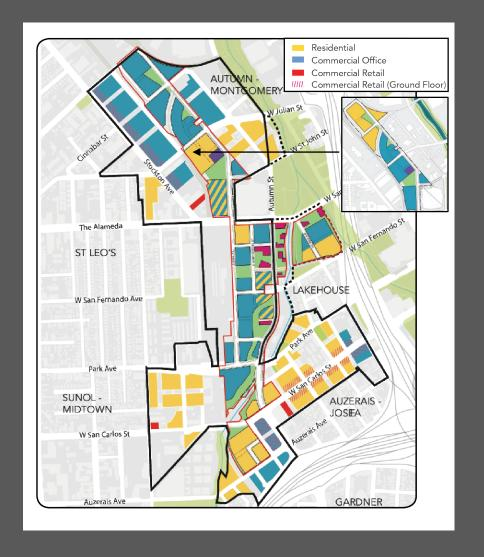






More: Mixing of Uses, Height, Housing







Project Timeline

2018

- Engage community to understand concerns and goals
- Adopt
 Memorandum
 of
 Understanding
 with Google

Fall 2019

- Initial application submitted
- Start review process
- Environmental scoping meeting

Fall 2020

- Submittal of updated application with proposed Design Standards and Guidelines
- Draft Environmental Impact Report

Spring 2021

- DraftDevelopmentAgreement
- Public hearings to consider the project (City Council = final decision maker)

Next phases

- Design review of future buildings and site plans
- Building and construction permits
- Construction



Draft Environmental Impact Report (DEIR)

Draft EIR is available at: www.sanjoseca.gov/GoogleProject

- Public Comment Period: October 7 November 23 (5:00 PM)
- Only written comments will be included in the Final EIR.
- Submit comments by:
 - 1) E-mail: shannon.hill@sanjoseca.gov
 - 2) Postal mail, address to:


Shannon Hill, Planner III

Department of Planning, Building,

and Code Enforcement

200 E. Santa Clara Street, T-3

San Jose, CA 95113

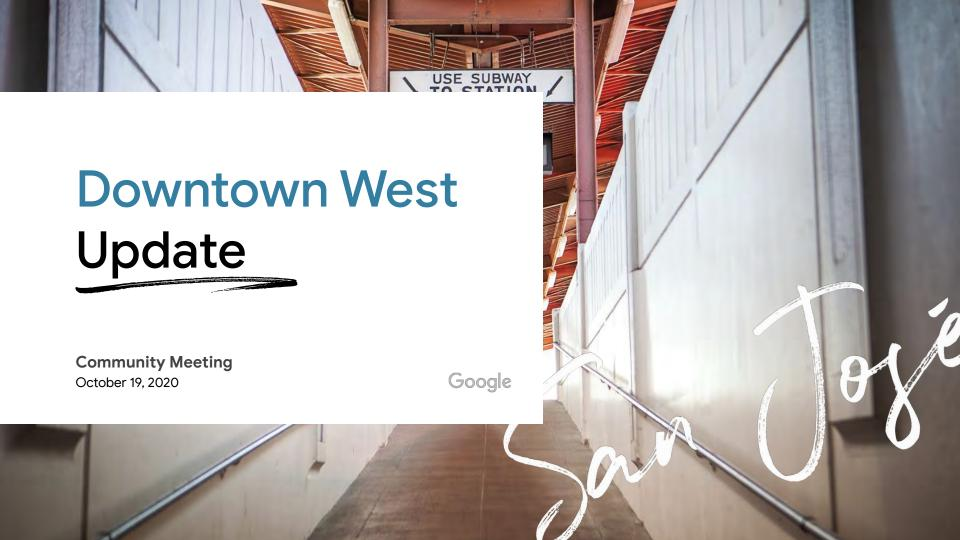




Questions/comments received in advance (City)

- Amount of housing v. jobs
- Concerns about homelessness
- Concerns about traffic
- Green space; emphasis on walking, biking, and transit
- Questions about trail connections, building design, and height





Downtown West Update

Project presenters



Bhavesh ParikhDirector of Real Estate Development
Downtown West
Google



Laura Crescimano Co-founder / Principal Sitelab Urban Studio

Building resilient neighborhoods that capture the essence of San José

San José has asked us to step away from a campus or traditional financial district and move towards a central social place. One that acknowledges both the physical and programmatic elements that make communities stronger in the face of the social challenges of our era.









VISION FOR DOWNTOWN WEST

Supporting San José's health and resilience

6.5x

housing under DSAP (in project boundary) 4,000

total housing units

25%

affordable

500K

sf retail, cultural, arts, education, active uses

15 ac

parks and open space

including

4.25 ac

acres of expanded riparian habitat

7.3M

1/2 of developabl

of developable area for non-office

Zero

net new CO₂ emissions

How we deliver on this project



Design Programs Partnerships



Supporting San José's Health and Resilience



Make a 20-minute city

Having a range of essential amenities is the key to resilience



Meet on the streets

Where our communities come together and make things happen



Follow nature's lead

Let ecology breathe, and everything else will follow



Start with people

Human experiences define everything from big to small



Be bold and different

Lean into San José's historic spirit of creativity and entrepreneurship

Downtown West Design Standards and Guidelines (DWDSG)



~80 acres of detailed design over time

30+

buildings

10

different parks, tailored to context ~3 mi

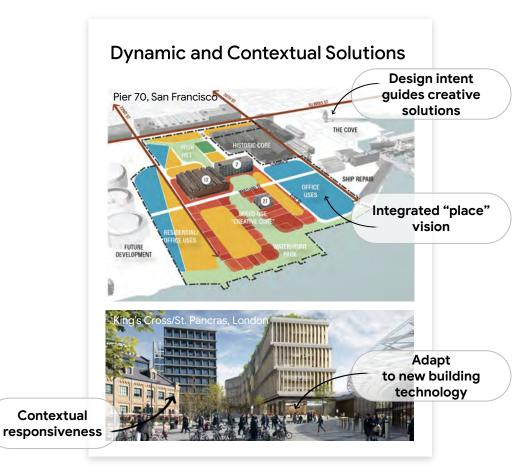
of street improvements

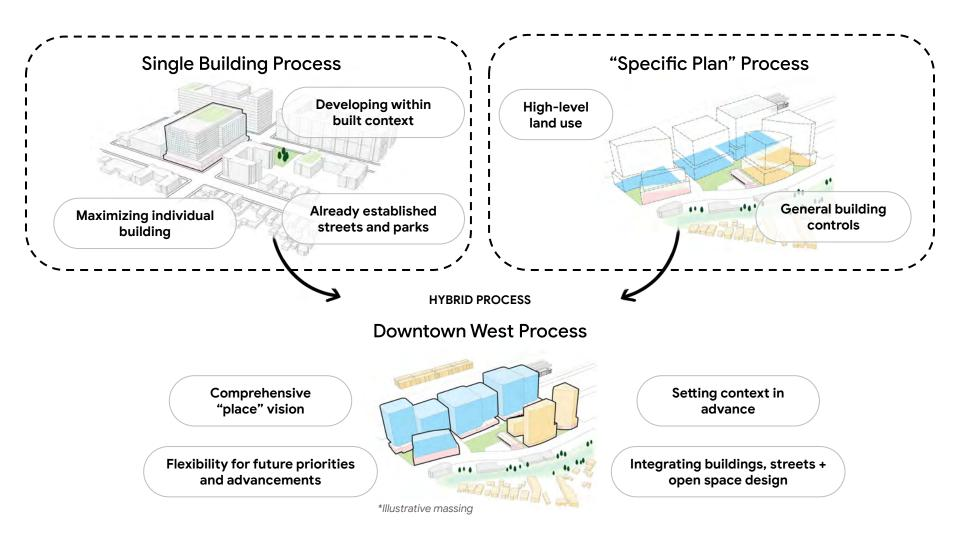
10+

years of phased construction

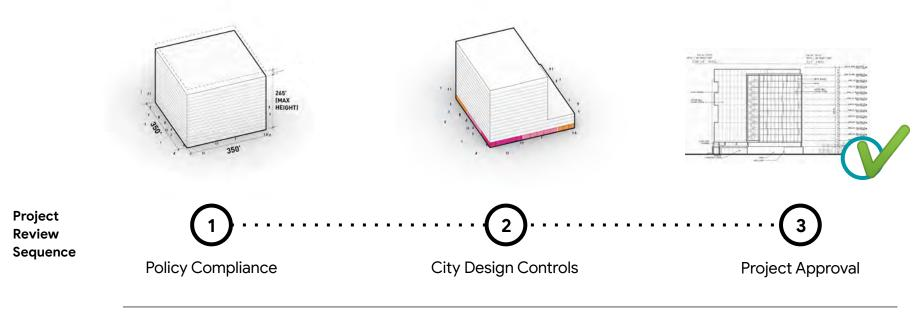
TWO DIFFERENT APPROACHES

Design at Once, Repetitive Solutions Repetitive architecture Limited variety © Håkan Dahlström





Single Building Process



Relevant Documents

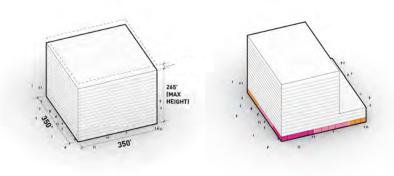
GENERAL PLAN
DOWNTOWN STRATEGY
DIRIDON STATION AREA PLAN

DOWNTOWN DESIGN GUIDELINES
COMPLETE STREETS DESIGN
STANDARDS & GUIDELINES
MUNICIPAL CODE

DETAILED DESIGNS

PROJECT APPROVAL

Proposed DW Process



Project Review Sequence

Policy Compliance

City Design Controls

Project Approvals

Conformance Reviews

Relevant Documents GENERAL PLAN
DOWNTOWN STRATEGY
DIRIDON STATION AREA PLAN

(as amended)

DOWNTOWN DESIGN GUIDELINES
COMPLETE STREETS DESIGN
STANDARDS & GUIDELINES
MUNICIPAL CODE
(as amended)

EIR
DEVELOPMENT AGREEMENT
PD ZONING
PD PERMIT (DWDSG +)

DETAILED DESIGNS

DOWNTOWN WEST DESIGN STANDARDS AND GUIDELINES

Chapters



LAND USE



MOBILITY



OPEN SPACE



LIGHTING AND SIGNAGE





SUSTAINABILITY



Active Uses



COMMERCIAL



ARTS + CULTURAL



RETAIL



CHILDCARE + EDUCATION



INSTITUTIONAL



NON-PROFIT, COWORK AND SMALL BUSINESS

Active Uses:

COMMERCIAL

RETAIL / RESTAURANT

ARTS

CULTURAL

LIVE ENTERTAINMENT

COMMUNITY CENTER

INSTITUTIONAL

CHILDCARE

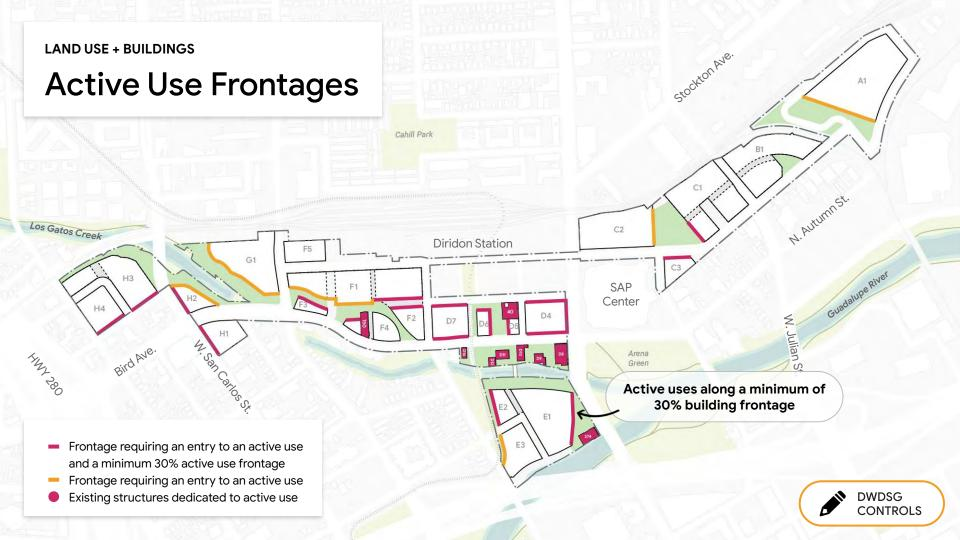
EDUCATION

MAKER SPACES

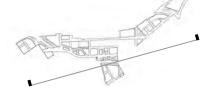
NON-PROFIT

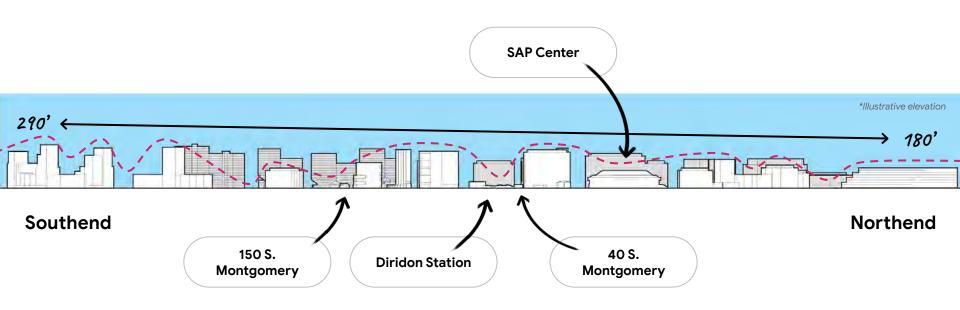
SMALL-FORMAT OFFICE SPACE



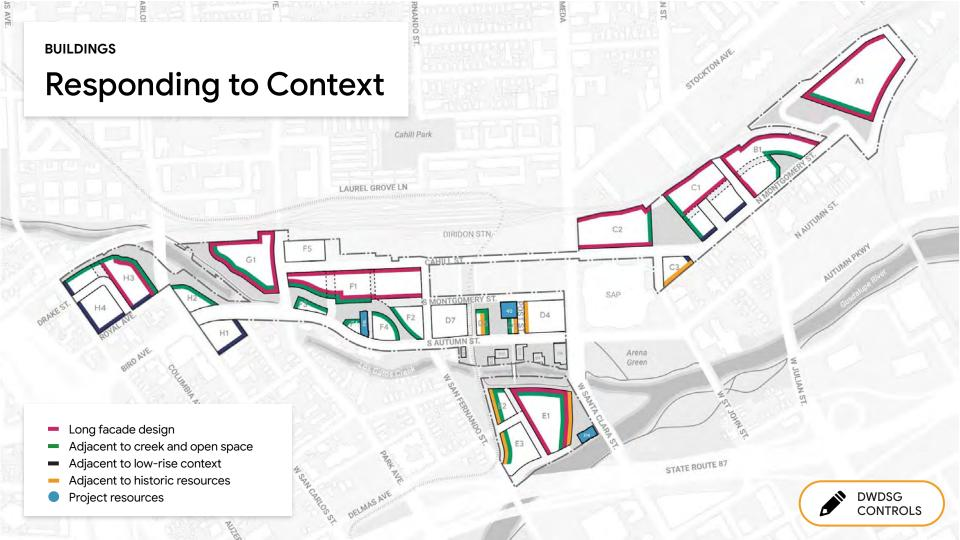


Range of Heights



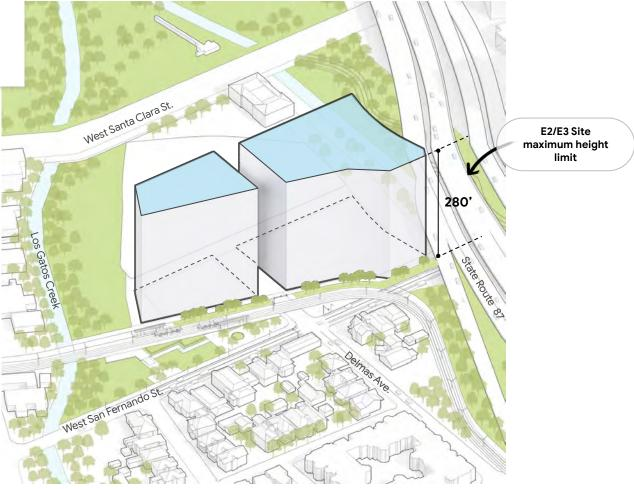






BUILDINGS EXAMPLE

Starting Envelope



*Illustrative massing

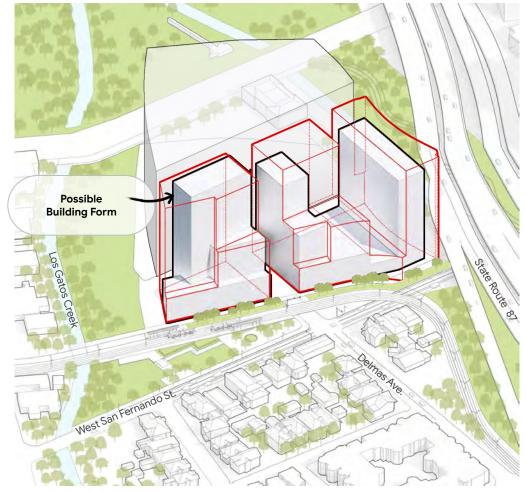
BUILDINGS EXAMPLE 60' Tower Separation Buildable Envelope (DDG) 30' Riparian Setback from Guadalupe River Lower than 150' in Height within 200' from the Lakehouse District edge Average of 20' Setback for 50% of linear frontage along the Lakehouse District Average 100' Los Gatos Creek Setback West San Fernando St.

*Illustrative massing

BUILDINGS EXAMPLE

Possible Form





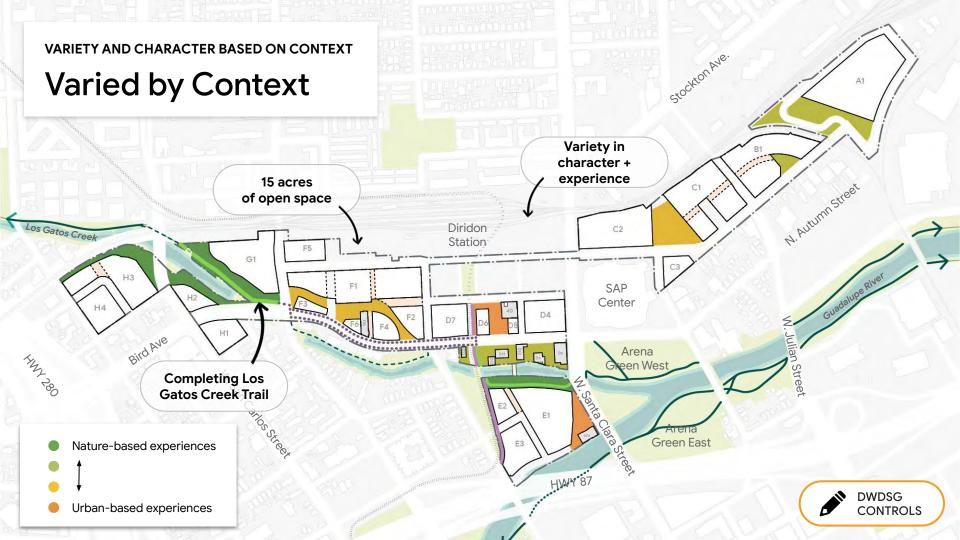
*Illustrative massing

BUILDINGS EXAMPLE

Street View







OPEN SPACE

Programs + Elements



RIPARIAN PLANTING



ECOLOGICAL DEMONSTRATION



LOS GATOS CREEK MULTI-USE TRAIL



COMMUNITY GARDEN



PAVILION STRUCTURE



OUTDOOR PERFORMANCE SPACE



FLEXIBLE LAWN



Range across all open spaces

PROMENADE



UNDERSTORY PLANTING



CREEK OVERLOOK / VIEWING PLATFORM



DOWNTOWN TO DIRIDON STATION SHARED-USE PATH





DOG RUN OR DOG PARK



EVENT. ROTATING VENDOR. OR FOOD TRUCK ACCESS



INFORMAL RECREATION



PLAZA



RE-OAKING





WALKING PATH



CANOPY STRUCTURE



PICNIC OR BARBEQUE



WATER FEATURE



OUTDOOR PROGRAM AREA



PROGRAM DECK



TREE GROVE



BOARDWALK



NATURE PLAY



KIOSK



PLAYGROUND





LOS GATOS CREEK PARK



















RIPARIAN PLANTING

LOS GATOS CREEK
MULTI-USE TRAIL

CREEK OVERLOOK / VIEWING PLATFORM

WALKING PATH

ECOLOGICAL DEMONSTRATION

UNDERSTORY PLANTING

ANCHOR PLAZA

PROGRAM DECK



+ COMPLEMENTARY
PROGRAMS
(2 REQUIRED)





INFORMAL RECREATION



ART

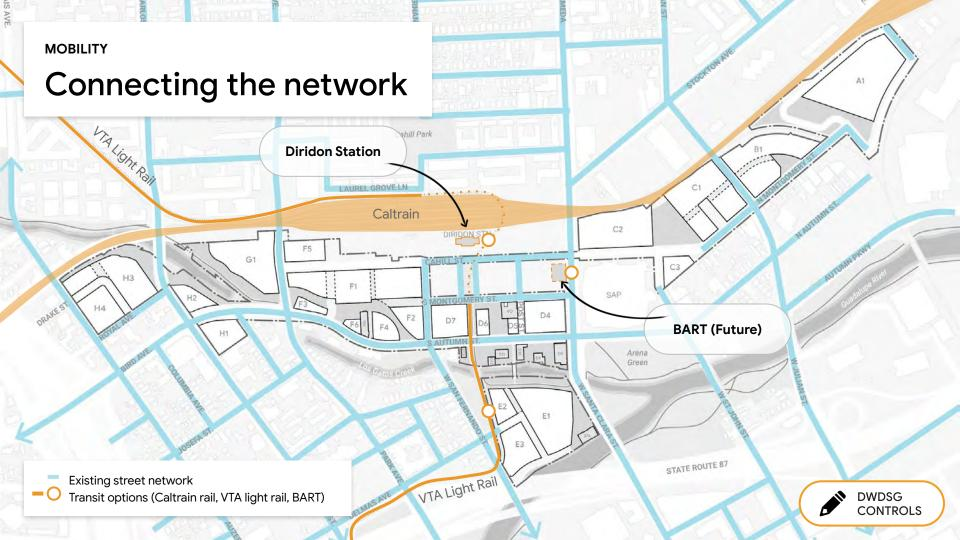


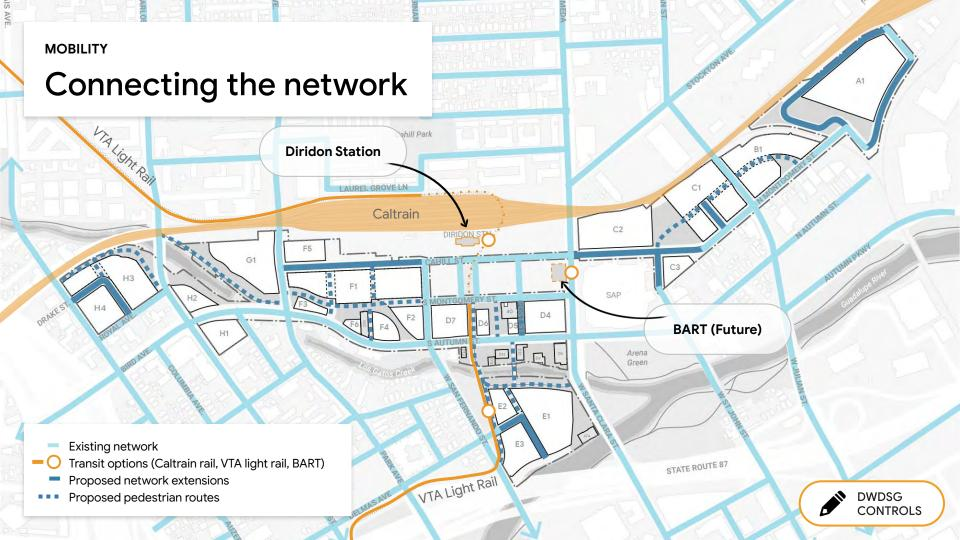


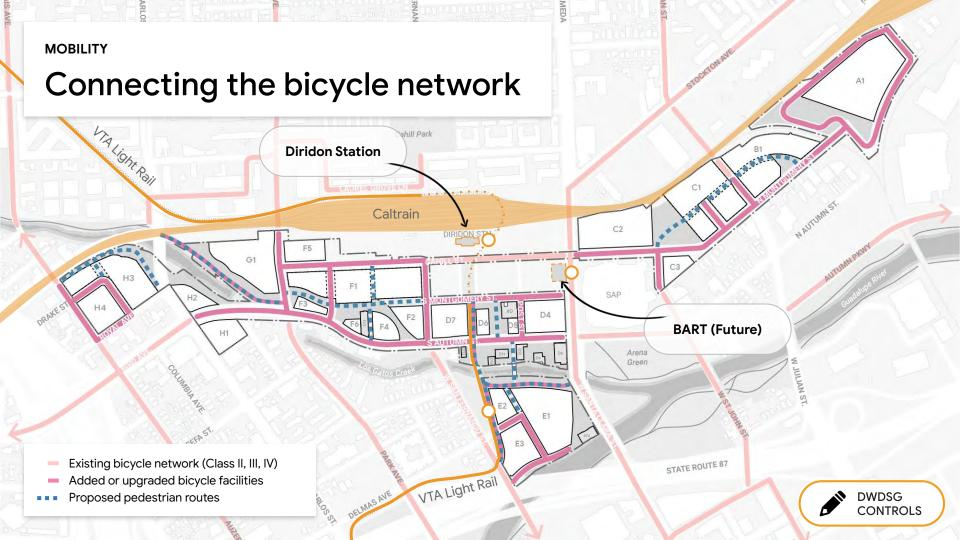
OUTDOOR PROGRAM AREA












MOBILITY

Bird Avenue





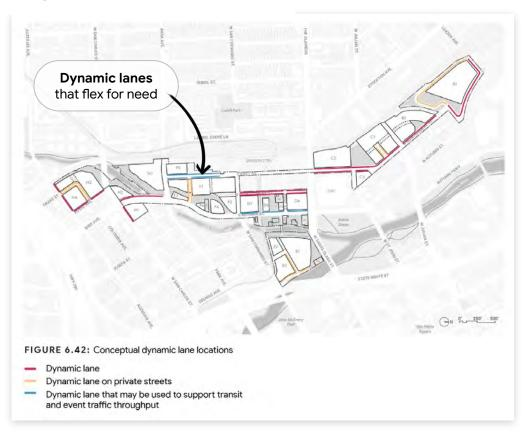
Bird Avenue

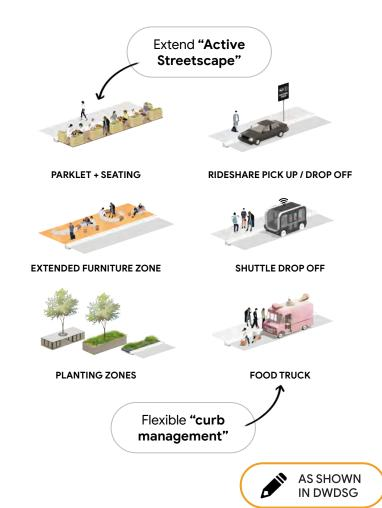


Active Streetscape Curb-to-curb Active Streetscape

MOBILITY

Dynamic Lanes





Highlights



Sidewalks designed for people



Protected bikeways with planted buffers



Mobility Hubs for improved public transit



Built-in flexibility



Shared Streets for all modes

DOWNTOWN WEST DESIGN STANDARDS AND GUIDELINES

Chapters



LAND USE



MOBILITY



OPEN SPACE



LIGHTING AND SIGNAGE





SUSTAINABILITY

We want to hear from you





COMMUNITY ENGAGEMENT

Imagine Together: What do you see in Downtown West?

INVITATION

View new illustrations depicting the potential look and feel of a few sites within the project.

SHARE YOUR THOUGHTS

What kinds of programs are you most interested in? In looking at these images, what would you like to see for you and your family?

CONTEXT

After seeing responses from the community, we'll release updated illustrations, continuing to co-create with the community as the plans develop. SHARE YOUR FEEDBACK: bit.ly/dwinsights

Illustrative View



Illustrative Rendering Format

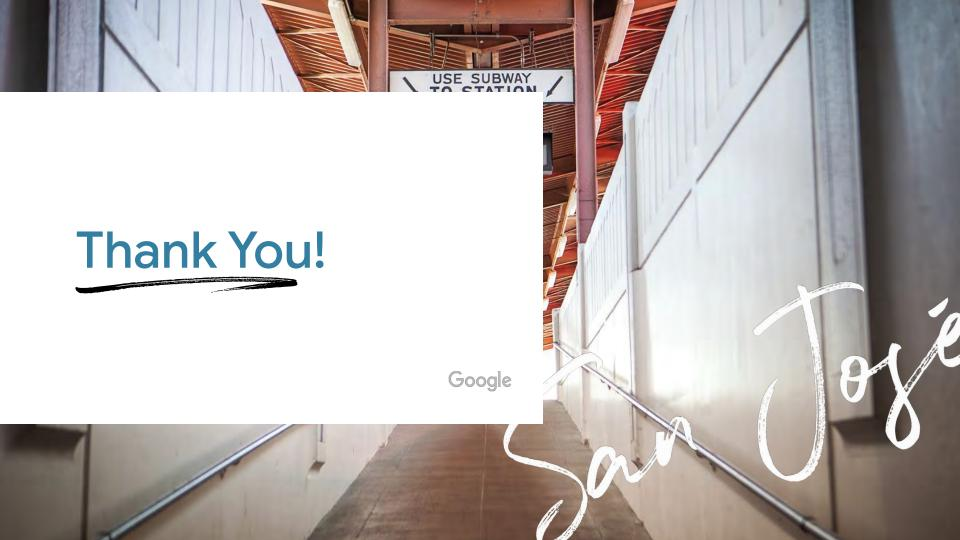
Sketch Selects



The Meander Sketch Format



Los Gatos Creek Sketch Format



Upcoming Engagement

Diridon Station Area Advisory Group (SAAG) meeting: Nov. 9

Info sessions/public meetings:

- Parks and Recreation Commission: Nov. 2
- Historic Landmarks Commission: Nov. 4
- City Council Study Session: Nov. 16
- Planning Commission: Dec. 2
- Airport Land Use Commission: Dec. 16

Google-hosted engagement: g.co/sanjose

Community Partner Events:

- Vietnamese Community Workshop (VAR, CatalyzeSV): Oct 21
- SOMOS Mayfair Cafecitos for Small Businesses (Oct 29) and Residents (Nov 13)
- Transit, Walking, and Biking in the Diridon Station Area (Friends of Caltrain): Nov. 13
- Artists/Creatives Workshop (Catalyze SV + Arts organizations): Nov 21
- Virtual Open House(s) on the Diridon Station Area (Trinity Episcopal Cathedral): TBD
- Diridon Experience Workshop (San Jose Jazz): TBD
- African American Community Service Agency events: TBD



How to provide additional feedback

1. Visit www.diridonsj.org/fall2020-google to submit questions and comments

2. See www.diridonsj.org/fall2020 for additional community engagement events and public meetings occurring this fall

3. Email <u>shannon.hill@sanjoseca.gov</u> for Draft Environmental Impact Report comments



Website and Contact Information

- Project information: www.sanjoseca.gov/googleproject
- General Project Questions: James Han, james.han@sanjoseca.gov
- Environmental Review: Shannon Hill, shannon.hill@sanjoseca.gov
- Utilities/Infrastructure: Vivian Tom, vivian.tom@sanjoseca.gov
- Transportation Analysis: Manjit Banwait, manjit.banwait@sanjoseca.gov
- Open Space/Parks: Larissa Sanderfer, larissa.sanderfer@sanjoseca.gov
- DOT Roadway Analysis: Florin Lapustea, Florin.Lapustea@sanjoseca.gov
- Transportation Planning: Eric Eidlin, Eric.Eidlin@sanjoseca.gov
- Community Engagement: Lori Severino, lori.severino@sanjoseca.gov
- Media inquiries: Cheryl Wessling, cheryl.wessling@sanjoseca.gov



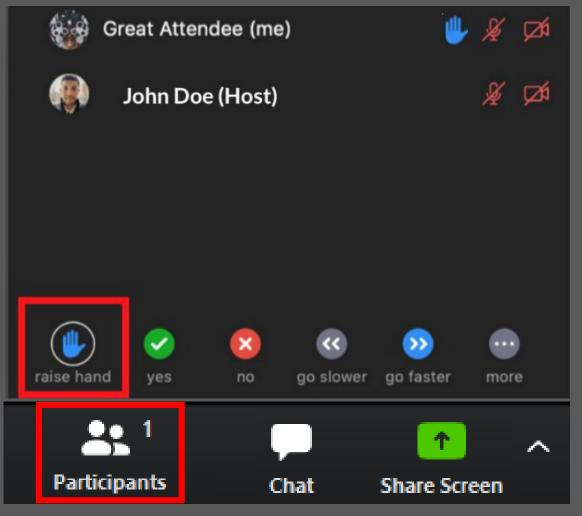
Live Poll

- What topic are you most interested in?
- What is your project understanding after seeing the presentation?



Breakout Meeting Facilitation

RAISE HAND FEATURE



Meeting Discussion: via Raise Hand feature

By Computer/Tablet – please open the Participants window and select the *Raise*Hand feature at the bottom of the window.

By Phone – if you're calling in please *dial* *9 to activate the *Raise Hand* feature.

The meeting facilitator (Dave) will recognize you and unmute your mic.

Comments received via email before the meeting will be part of the public record and included in the meeting summary.

